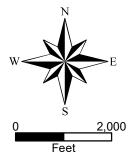


Base Map Source: ESRI

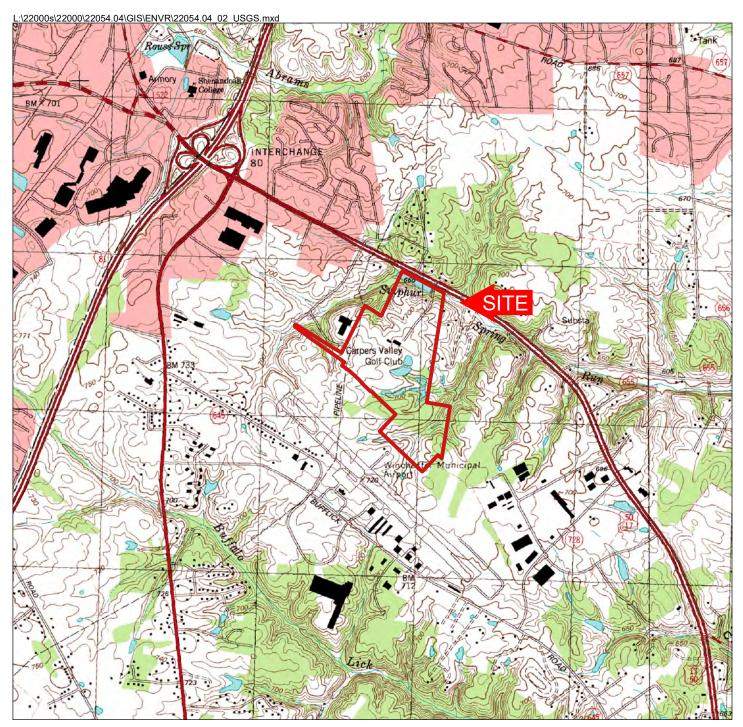


**Vicinity Map Carper's Valley** WSSI #22054.04 Original Scale: 1" = 2000'



Wetland Studies and Solutions, Inc. a DAVEY € company

Exhibit 1



USGS Quad Map Winchester, VA 2001 Carper's Valley WSSI #22054.04 Original Scale: 1" = 2000'

Latitude: 39°09'03" N Longitude: 78°08'37" W

Hydrologic Unit Code (HUC): 020700040901

Name of Watershed: Opequon Creek-Sulphur Spring Run

COE Region: Eastern Mountains and Piedmont



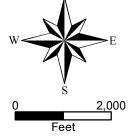


Exhibit 2